





ECOWAS MULTINATIONAL MARITIME COORDINATION

CENTRE

(MMCC ZONE F)

WEEKLY MARITIME SECURITY AND SAFETY REPORT



26 MARCH – 01 APRIL 2021

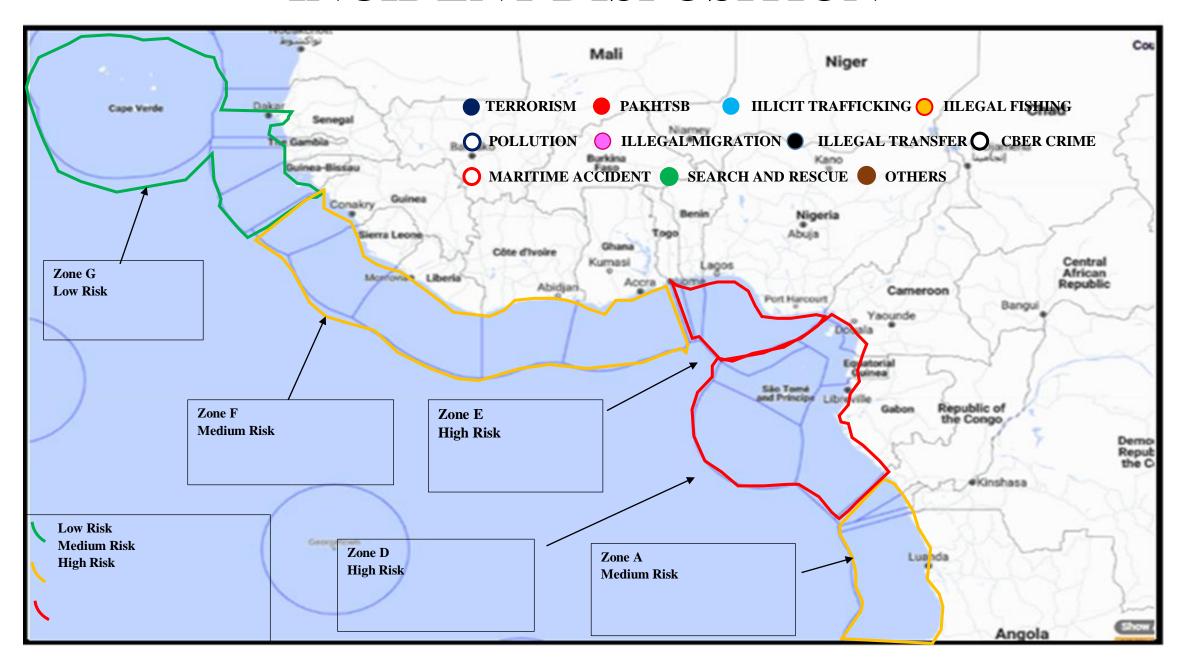
OVERVIEW

- The general maritime safety and security situation in Maritime Zone F and the Gulf of Guinea (GoG) remained safe and secure.
- Maritime Zone F recorded one incident.
- See details of incidents for more information

INCIDENT RECORD

Category	Type of Incidents	No of Incident in Zones				
		A	D	E	F	G
TERRORISM	Terrorism					
PIRACY/ ARMED ROBBERY/KIDNAPPING/HIJACKING/FIRING UPON/THEFT/SUSPICIOUS APPROACH/BOARDING (PAKHFTSB)	Hijacking					
	Kidnapping					
	Armed Robbery					
	Firing Upon					
	Robbery/Attempt Robbery					
	Attempt Boarding				1	
	Boarding					
	Theft					
	Suspicious Approach					
	Human					
ILLICIT TRAFIC	Drug					
	Weapons/Ammunitions					
	Smuggling					
I.U.U FISHING	Industrial Fishing					
	Craft Fishing					
POLLUTION						
ILLICIT MIGRATION	Organized Migration					
	Stowaways					
ILLEGAL TRANSFER	Illegal Bunkering					
	Oil Robbery					
CYBER CRIMINALITY						
MARITIME ACCIDENT	Shipwreck					
	Collision					
	Sinking					
	Damage					
SEARCH AND RESCUE	Men Overboard					
	Assistance And Towing					
	Sanitary Evacuation					
	Capsized					
OTHERS						

INCIDENT DISPOSITION



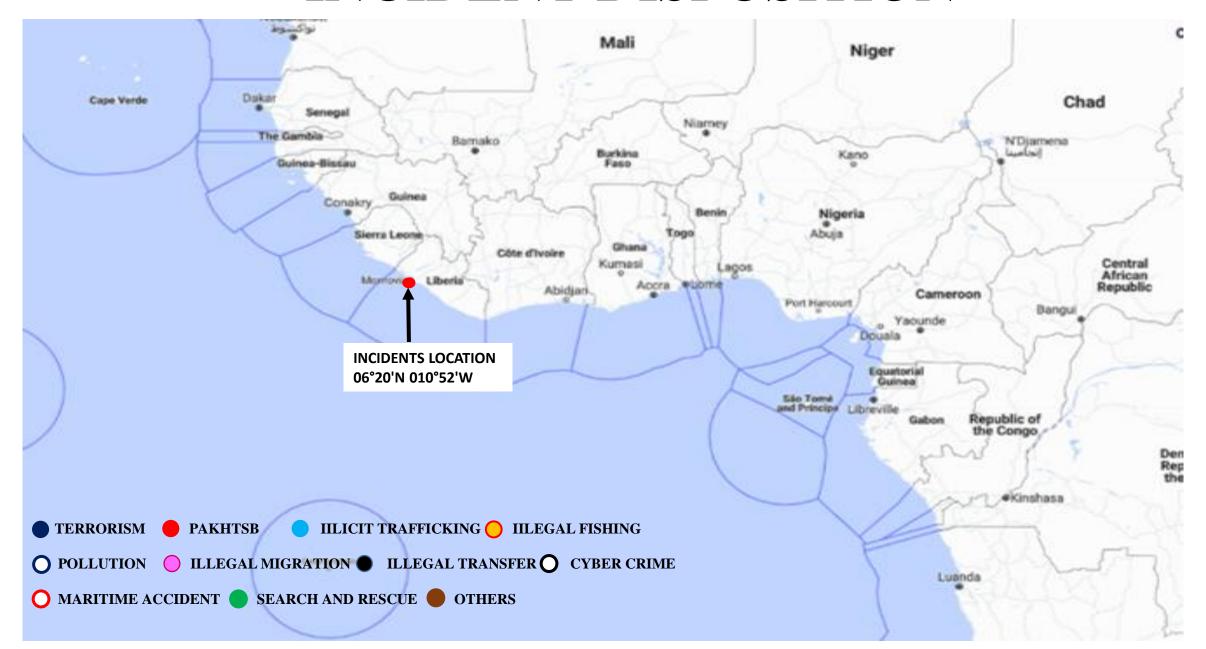
DETAILS OF INCIDENT

Attempted Boarding – Monrovia anchorage, Liberia.

On 28 March 2021 at 0330 UTC, the Liberian flag bulk carrier AFRICAN MAGNOLIA reported an attacked in position 06°20'N 010°52'W at the Monrovia anchorage, Liberia.

According to the report, two perpetrators in a wooden boat with an outboard motor attempted to board the vessel at the anchorage. The perpetrators fled when the duty watch detected them and raised the alarm. The vessel and crew are reported safe.

INCIDENT DISPOSITION



GENERAL COMMENTS

- Generally, for the past week has become calm whiles the number of kidnapping cases have reduced as compared to 2020. However, the number of crew kidnapped have increased.
- Port Authorities and security agencies are encouraged to increase patrols within anchorage areas to deter perpetrators and maintain security.
- All vessels operating within the general area are advised to remain vigilant and keep sharp anti-piracy lookout as the pirates have resumed operations towards the Western frontier of the Gulf of Guinea.

• All countries especially Benin, Togo and Ghana are to be on high alert and be ready to respond to incidents at short notice.

FORCAST FOR THE COMING WEEK AND ADVISORIES

FORECAST

- General Maritime Security Situation in the Maritime Zone F is expected to remain relatively safe. However the possibility of petty theft and armed robberies within ports and anchorages in maritime Zone F remains likely.
- Maritime Zone E and D are expected to be relatively safe. Kidnappings, Firing Upon and Armed Robberies are likely at anchorages and at sea.
- Maritime Zone A and G are expected to remain incident free.

ADVISORIES

- Merchant vessels sailing about 50 nm from the coast are likely to encounter artisanal and trawling fishing by night vessels.
- Vessels sailing in the proximity of the Jubilee Oil Fields are to remain at least 8 nm from the oil platforms to avoid being confronted /challenged by security escort vessel within the area. Mariners are cautioned to be on the alert at all times and report any suspicious activity to MMCC Zone F for immediate assistance.
- Ships at anchorages and ports are to maintain sufficient duty watch especially from 2200 hours 0400 hours and ships at anchorages to be extra vigilant.

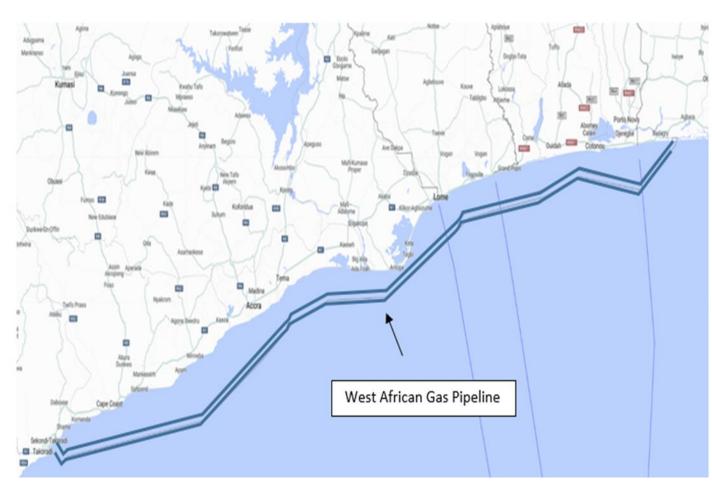
NOTICES

Oil Fields

• All vessels transiting close to the oilfields are to observe the promulgated maritime safety and security zones around the oil fields.

West African Gas Pipeline

- The West African Gas pipeline extends from Takoradi in Ghana to Nigeria. The pipeline since its installation has experienced periodic breakages due to fishing and anchoring activities on the pipeline.
- The position of the pipeline is shown on maritime charts.
- All vessels transiting the coastal areas between Ghana and Nigeria are to avoid anchoring and fishing within the pipeline protective zone.



MARITIME INFORMATION OF INTEREST

• Ever Given's Crew May Risk Arrest.

• https://www.maritime-executive.com

METEOROLOGICAL FORECAST

16-Day Marine Weather Forecast What's new?

Thursday 4/1

Morning 📂

Light S winds with a slight chop. Very small mid period waves.

Winds: S 8 to 11 knots.

Seas: SSW 3 feet at 11 seconds.

Afternoon >

Light SE winds with a slight chop. Very small mid period waves.

Winds: SE 6 to 8 knots.

Seas: SSW 3 feet at 11 seconds.

Friday 4/2

Morning 📂

Breezy S winds with moderate choppy seas. Very small mid period waves.

Winds: S 11 to 15 knots.

Seas: SSW 3 feet at 11 seconds.

Afternoon >

Light and variable winds with smooth seas. Small mid period waves.

Winds: SSW 4 to 6 knots

Seas: SSW 3 feet at 10 seconds.



CONTACT DETAILS NATIONAL AND ZONAL CENTERS

ZONE E	TELEPHONE	EMAIL	
MMCC COTONOU	+ 229 61040475	Zonee.mmcc@gmail.com	
MOC LAGOS	+ 234 07056893142	wncrmac01@gmail.com	
RMRCC LAGOS	+ 234 7000700010	Rmrcc.nigeria@yahoo.fr	
MOC COTONOU	+ 229 21317543	forces.navales@yahoo.com	
MOC LOME	+ 228 22237083	base.marine@yahoo.com	
ZONE F	TELEPHONE	EMAIL	
MMCC ZONE F (ACCRA)	+ 233 547976523	zonefmmcc@gmail.com	
MOC (TEMA)/NHQ MOC	+233299101118/+233299010951	encmoc@gmail.com / GNHQMOC@gmail.com	
MOC (TAKORADI)	+233299101066	wncmoc@gmail.com	
MOC ABIDJAN	+ 225 23454326	MOC.abidjanCI@gmail.com	
MOC ABIDJAN	+225 21000643	abidjan.mrcc@gmail.com / alertes@mrcc-abidjan.net	
MOC SANPEDRO	+233 302777991	moc.marinesp.ci@gmail.com	
MOC MONROVIA	+ 231 776129865	mahawajuana@gmail.com	
MOC FREETOWN	+ 232 78194359	jocopsintel@gmail.com	
MOC CONAKRY	+224621222297	compremargui@gmail.com	
ZONE G	TELEPHONE	EMAIL	
MMCC CAPE VERDE	+ 238 9851567	CCCosmar@gmail.com	
MOC DAKAR	+ 221 338265001	marinenat@orange.sn	
MOC BANJUL	+ 220 7708818	gamnavy@rocketmail.com	

DEFINITION OF TERMS

PIRACY

- (A) Any illegal acts of Violence or Detention, or any act of Depredation, committed for private ends by the crew or the passengers of a private ship or a private aircraft, and directed: (i) on the High Seas, against another Ship or Aircraft, or against persons or property on board such ship or aircraft. (ii) against a ship, aircraft, persons or property in a place outside the jurisdiction of any State.
- (B) Any act of voluntary participation in the operation of a ship or of an aircraft with knowledge of facts making it a pirate ship or aircraft.
- (C) Any act of inciting or of intentionally facilitating an act described in subparagraph (a) or (b).

ARMED ROBBERY AT SEA

Any unlawful act of Violence or Detention, or any act of Depredation or Threat other than an act of Piracy, directed against a Ship or against Persons or Property onboard such Ships, within a States jurisdiction over such offences.

- **HIJACK**: Vessels taken by attacker, no longer under the control of the master.
- **FIRED UPON/ATTACK**: Use of weapon by assailants at vessel or boarding with intent to take control of the vessel.
- **BOARDING**: Unauthorized boarding of a vessel by persons not part of its complement without taken control of the vessel.
- **ROBBERY**: Theft realize in territorial waters with threat or violence to crew.
- **THEFT**: Theft realize in territorial waters with no violence.

• ILLEGAL UNREPORTED UNREGULATED FISHING.

Illegal fishing conducted by national or foreign vessels in contravention of laws and regulations. Fishing conducted by vessels flying the flag of States that are parties to a regional fisheries management organization but operate in contravention of the conservation and management measures. Fishing in violation of national laws or international obligations. Fishing activities which have not been reported, or have been misreported. Fishing in the area of application of a regional fisheries management organization that are conducted by vessels without nationality. Fishing in areas or for fish stocks in relation to which there are no applicable conservation or management measures.

MARITIME MIGRATION.

STOWAWAY: A person who hides on a ship, aircraft, or other vehicle 2. Someone who hides on a ship or aircraft to travel without having to pay.

• ILLICIT TRADE.

ILLEGAL BUNKERING: Bunkering is a term used to describe the process of filling a ship with oil (or coal). Illegal oil bunkering is a euphemism for theft.

• OTHER MARITIME INCIDENCES.

SUSPICIOUS APPROACH: All other unexplained activity in close proximity of an unknown vessel.

SIGHTING AND IRREGULAR ACTIVITY: All suspicious information with no proof of intent to board the vessel.



CONTACT DETAILS MMCC ZONE F

ECOWAS MULTINATIONAL MARITIME COORDINATION CENTRE (MMCC ZONE F) Christianborg Castle, Osu Accra, Ghana

Email: zonefmmcc@gmail.com / zonefmoc@gmail.com

Website: www.mmcczonef.com

Telephone: +233246476924 / +2330302736817 / +2330302736804 / +2330302736806

Satellite Phone: +870778617068

Radio: HF 8657 KHZ

Radio: VHF CH 16